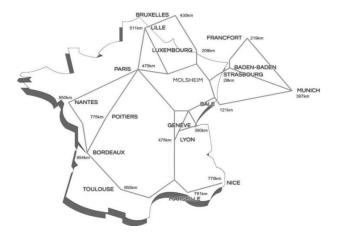


## How to get there?

## By car:

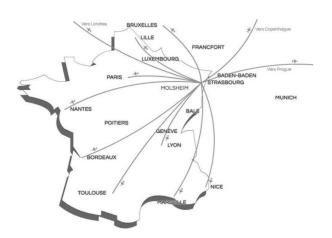
From the A35, follow the A352 (St-Dié, Schirmeck, and Molsheim), take the exit 11A (Molsheim, Dorlisheim). Go straight to Molsheim in the Rue de la Commanderie. Turn right onto Route EcoSpace. Thereafter you will reach our parking lot, which is locked at night with a digital code.

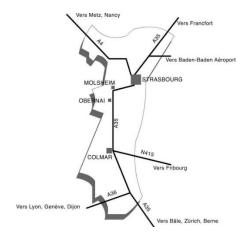
GPS coordinates: 48.5329716 - 7.4978726



## By train:

From the train station in Molsheim, turn left into Rue de la Commanderie and follow this road until the traffic light (approx. 650 meters). Then turn left onto Route EcoSpace. The distance from the station to the hotel is approximately 800 meters. By foot this trip takes approximately 10-15minutes.





## By plane:

Take a taxi or rental car, leaving the airport Strasbourg / Entzheim, take the D392 and follow the A352 (St-Dié, Strasbourg, Molsheim). Take the exit 11A (Molsheim, Dorlisheim). Drive straight and in Molsheim take the Rue de la Commanderie. Turn right onto Rue Eco Space (the trip takes 15-25 Minten).

